Indian River County Purchasing Division purchasing@ircgov.com



ADDENDUM NO. 4

Issue Date: September 22, 2023

Project Name: IRC-2115: Trans Florida Railway Trail from Fellsmere to West of I-95

Bid Number: 2024006

FDOT FM No.: 446073-1-58-01

Bid Opening Date: October 4, 2023 at 2:00 p.m.

This addendum is being released to provide modifications to the bid documents and answer bidder questions.

The information and documents contained in this addendum are hereby incorporated in the invitation to bid. This addendum must be acknowledged where indicated on the bid form, or the bid may be declared non-responsive.

Modifications to Bid Documents:

Questions must be received by 2:00 p.m. on September 25, 2023 to be considered.

- Replace Itemized Bid Schedule (Section 00310-3), with the attached <u>Itemized Bid Schedule</u> –
 Addendum 4.
- Section 00520, Agreement, Article 4-Contract Times, Item 4.02, and Section 00550-Notice to Proceed Substantial Completion time for the contract has been increased from 90-days to 210-days. Final Completion time for the contract has been increased from 120-days to 240-days.
- Replace Plan Sheet C4, Summary of Quantities, Pay Items and Drainage Pipes with <u>Plan Sheet C4</u>, Summary of Quantities, Pay Items and Drainage Pipes – Addendum 4
- Replace Plan Sheet C9a, Listed Species Special Construction Notes with Plan Sheet C9a, Listed Species Special Construction Notes Addendum 4
- Replace Plan Sheet C22, Plan and Profile with Plan Sheet C22, Plan and Profile Addendum 4
- Replace Plan Sheet C30, Plan and Profile with Plan Sheet C30, Plan and Profile Addendum 4

Questions and Answers

- 1. Please verify the staging and decontamination areas for construction equipment.

 Attached see Exhibit 1 and Exhibit 2 maps showing the staging area and decontamination site.
- 2. Please provide confirmation of the following number for FDOT form
 - a) Item/Segment number **446073-58-01**
 - b) FDOT L.A.P number G2L32
 - c) The FAP number (Federal Aid Project) D422-0740-B
 - d) FDOT Department number FM 446073-1-58-01
- 3. What is the estimate for the project?

The correct estimate for the project is \$833,018.40.

- 4. Is the contractor to assume no removal of unsuitable materials? Without a soils report there would be no option to quantify the quantity of unsuitable materials, it they exist.
 - A soils investigation was not performed for this project. It is assumed that no unsuitable materials will be encountered that require removal.
- 5. The heavy-duty typical section on Plan Sheet C22 calls for 2" of Type SP-12.5, but there is no bid item for this thickness. Will we get a revised bid form to reflect this thickness?
 - The quantity (tons) of Type SP-12.5 Asphalt required to construct the 2" heavy-duty section is included in Pay Item 334-1-13B and has been rounded up to 34 Tons in the Itemized Bid Schedule.
- 6. The semi heavy-duty typical section on Plan Sheet C22 calls for 1.5" of Type SP-12.5, but there is no bid item for this thickness. Will we get a revised bid form to reflect this thickness?
 - The quantity (tons) of Type SP-12.5 Asphalt required to construct the 1-1/2" semi heavy-duty section is included in Pay Item 334-1-13B and has been rounded up to 34 Tons in the Itemized Bid Schedule.
- 7. Bid item 285-711 (OBG 11 12" Cemented Coquina) appears to be off by 100 SY. Please clarify this quantity of 43 SY is correct?
 - The attached revised Plan Sheet C4, Pay Item 285-711 quantity has been revised to 143 SY.
- 8. The Pavement and Saw-cut and Butt Joint Detail on Plan Sheet C30 appears to be from another project.

 The attached revised Plan Sheet C30 Pavement Saw-cut and Butt Joint Detail has been revised to show the proposed pavement connection to the existing trail.

Attachments:

Revised Itemized Bid Schedule

Revised Plan Sheet C4 – Summary of Quantities, Pay Items and Drainage Pipes

Revised Plan Sheet C9a – Listed Species Special Construction Notes

Revised Plan Sheet C22 – Plan and Profile - Heavy Duty Typical Trail Section

Revised Plan Sheet C30 – Plan and Profile – Pavement Saw-cut and Butt Joint Detail

Map Exhibit 1 - Trans-Florida Railway Trail Staging & Site Access

Map Exhibit 2 - Trans-Florida Railway Equipment/Vehicle Decontamination Site

PROJECT NAME: Trans-Florida Railway Trail

BID NO. 2024006 PROJECT NO. IRC-2115 FM NO. 446073-1-58-01

BIDDER'S Name:

	Item No.	Description	Unit	Quantity	Unit Price	Amount
10	1-1	MOBILIZATION	LS	1		
10	2-1	MAINTENANCE OF TRAFFIC	IS	1		
10	4-1	ARTIFICIAL COVERINGS/EROSION CONTROL ABATEMENT PRODUCTS	SY	8,150		
10	4-10-3	SEDIMENT BARRIER	LF	14,800		
10	4-15	SOIL TRACKING PREVENTION DEVICE	EA	2		
110	0-1-1	CLEARING & GRUBBING	AC	4.5		
120	0-1	REGULAR EXCAVATION	СУ	2,725		
120	0-6	EMBANKMENT	СУ	100		
16	0-4	TYPE B STABILIZATION 12" (LBR-40)	SY	13,100		
28	5-704	OPTIONAL BASE GROUP 4 (6" CEMENTED COQUINA) (LBR 100)	SY	10,500		
28	5-706	OPTIONAL BASE BROUP 6 (8" CEMENTED COQUINA) (LBR 100) (FPL EASEMENT AREA)	SY	202		
* 28	5-711	OPTIONAL BASE GROUP 11 (12" CEMENTED COQUINA) (LBR 100) (FPL EASEMENT AREA)	SY	143		
33	4-1-12	SUPERPAVE ASPHALT CONCRETE, TRAFFIC B (TYPE SP-9.5, 1.5")	TN	790		
* 33	4-1-13A	SUPERPAVE ASPHALT CONCRETE TRAFFIC C (TYPE SP-9.5) (FPL EASEMENT)	TN	24		
* 33	4-1-13B	SUPERPAVE ASPHALT CONCRETE TRAFFIC C (TYPE SP-12.5) (FPL EASEMENT)	TN	34		
430	0-175-115	PIPE CULVERT, OPTIONAL MATERIAL, ROUND 15" S/CD (RCP)	LF	24		
430	0-175-124	PIPE CULVERT, OPTIONAL MATERIAL, ROUND 24" S/CD (RCP)	LF	80		
430	0-175-224	PIPE CULVERT, OPTIONAL MATERIAL, ROUND 19"X30" S/CD (ERCP)	LF	40		
570	0-1-2	PERFORMANCE TURF, SOD (MATCH EXISTING)	SY	6,450		
70	0-1-11	SCRUB JAY SIGNAGE (INSTALLATION ONLY)	AS	2		
70	0-1-11A	SINGLE POST SIGN, UP TO 12 SF	AS	1		
519	9-78	BOLIARDS (COLIAPSIBLE)	EA	4		
99	ASBUILT SURVEYING AND RECORD DRAWING PREPARATION (BY REGISTERED SURVEYOR)		LS	1		
					SUB-TOTAL=	
	999-25A				ACCOUNT =	\$100,000.00
		TOTAL PROJECT BID AMOUNT (INCLU	DING	FORCE AC	COUNTS) =	

IS=Lump Sum AC=Acre EA=Each CY=Cubic Yard SY=Square Yard TN=Ton IF=Linear Foot AS=Assembly

NOTE: IF THERE IS A DISCREPANCY BETWEEN THE PIANS (SUMMARY OF PAY ITEMS) AND THE ITEMIZED BID SCHEDULE, THE BID SCHEDULE WILL BE UTILIZED FOR BIDDING PURPOSES.

TOTAL PRO	JECT BID	AMOUNT IN	WORDS

SUMMARY OF PAY ITEMS:

THIS PROJECT WILL REQUIRE REMOVAL OF EXISTING ASPHALT MILLINGS AND SEMI-FLEXIBLE PAVEMENT FROM SAT 127+04.10 TO STA 141+15.04. GRUBBING IS ESTIMATED TO LEAVE SURFACE 6" BELOW THE EXISTING GRADE, ON AVERAGE, AS REFERENCED ON THE SURVEY. REMOVAL AND DISPOSAL SHALL BE INCLUDED UNDER THIS PAY ITEM.

120-1 EXCAVATION SHALL INCLUDE REMOVAL AND DISPOSAL. QUANTITY CALCULATED IS IN SITUE WITH NO FLUFFING FACTOR APPLIED. QUANTITY CALCULATED USING 100% NON-SITE SOILS FOR TYPE 'B' STABILIZATION SECTION. EXCAVATION MATERIAL UNDER THIS PAY ITEM SHALL BE RE-USED ON SITE AS EMBANKMENT UNDER 120-6.

EMBANKMENT CALCULATED IN SITU, NO COMPACTION FACTOR APPLIED. EXCAVATION FROM PAY ITEM 120-1 SHALL BE USED FOR THIS ITEM.

INDIAN RIVER COUNTY SHALL PRODUCE SCRUB JAY SIGN GRAPHIC AND SIGN 700-1-11 POST ASSEMBLY. CONTRACTOR SHALL BE RESPONSIBLE FOR INSTALLATION AS DEPICTED ON APPROVED PLANS OR AS DIRECTED BY PARK PRESERVE STAFF.

519-78 CONTRACTOR SHALL INCLUDE MATERIAL COSTS AND INSTALLATION OF COLLAPSIBLE BOLLARDS. COLLAPSIBLE BOLLARD SHALL BE PER SPECIFICATION AS NOTED IN THE CONTRACT DOCUMENT, OR APPROVED EQUAL UPON REVIEW AND APPROVAL OF APPROVED EQUUAL BY IRC STAFF AND ENGINEER OF RECORD.

	SUMMARY OF DRAINAGE PIPES							
MARK	STATION	DESCRIPTION	SIZE	LENGTH	START PIPE	START INVERT	END PIPE	END INVERT
#1	68+23.93	RCP	15"	24 LF	10.11 RIGHT	25.00	13.89 RIGHT	25.00
#2	73+71.68	RCP	24"	40 LF	18.57 RIGHT	25.00	21.43 RIGHT	25.00
#3	83+09.52	RCP	24"	40 LF	19.90 RIGHT	26.40	20.10 LEFT	26.40
#4	141+00.0	ERCP	19''x30''	40 LF	17.11 RIGHT	22.50	22.89 LEFT	22.50

PAY ITEM NO.	DESCRIPTION	UNIT	PROJECT QUANTITY
	ROADWAY PAY ITEMS		
101-1	MOBILIZATION	LS	1
102-1	MAINTENANCE OF TRAFFIC	LS	1
104-1	ARTIFICIAL COVERINGS / EROSION CONTROL ABATEMENT PRODUCTS	SY	8,150
104-10-3	SEDIMENT BARRIER	LF	14,800
104-15	SOIL TRACKING PREVENTION DEVICE	EA	2
110-1-1	CLEARING AND GRUBBING	AC	4.50
120-1	REGULAR EXCAVATION	CY	2,725
120-6	EMBANKMENT	CY	100
160-4	TYPE B STABILIZATION 12" (LBR-40)	SY	13,100
285-704	OPTIONAL BASE GROUP 4 (6" CEMENTED COQUINA) (LBR 100)	SY	10,500
285-706	OPTIONAL BASE GROUP 6 (8" CEMENTED COQUINA) (LBR 100) (FPL EASEMENT AREA)	SY	202
285-711	OPTIONAL BASE GROUP 11 (12" CEMENTED COQUINA) (LBR 100) (FPL EASEMENT AREA)	SY	143
334-1-12	SUPERPAVE ASPHALT CONCRETE, TRAFFIC B (TYPE SP-9.5, 1.5")	TN	790
334-1-13A	SUPERPAVE ASPHALT CONRETE TRAFFIC C (TYPE SP-9.5) (FPL EASEMENT AREA)	TN	23.4
334-1-13B	SUPERPAVE ASPHALT CONRETE TRAFFIC C (TYPE SP-12.5) (FPL EASEMENT AREA)	TN	33.2
430-175-115	PIPE CULVERT, OPTIONAL MATERIAL, ROUND, 15" S/CD (RCP)	LF	24
430-175-124	PIPE CULVERT, OPTIONAL MATERIAL, ROUND, 24" S/CD (RCP)	LF	80
430-175-224	PIPE CULVERT, OPTIONAL MATERIAL, ROUND, 19"x30" S/CD (ERCP)	LF	40
570-1-2	PERFORMANCE TURF, SOD (MATCH EXISTING)	SY	6,450
700-1-11	SCRUB JAY TRAIL SIGNAGE (INSTALLATION ONLY)	AS	2
700-1-11	SINGLE POST SIGN, UP TO 12SF	AS	1
519-78	BOLLARDS (COLLAPSIBLE)	EA	4
999-1	ASBUILT SURVEYING AND RECORD DRAWING PREPARATION (BY REGISTERED SURVEYOR)	LS	1

		301	VIIVIANT OF L	JRAINAGE	FIFES			
MARK	STATION	DESCRIPTION	SIZE	LENGTH	START PIPE	START INVERT	END PIPE	END INVERT
#1	68+23.93	RCP	15"	24 LF	10.11 RIGHT	25.00	13.89 RIGHT	25.00
#2	73+71.68	RCP	24"	40 LF	18.57 RIGHT	25.00	21.43 RIGHT	25.00
#3	83+09.52	RCP	24"	40 LF	19.90 RIGHT	26.40	20.10 LEFT	26.40
#4	141+00.0	ERCP	19"x30"	40 LF	17.11 RIGHT	22.50	22.89 LEFT	22.50

ADDENDUM 4

Δ	REVISIONS	DATE
⋬	REVISED PAY ITEM NUMBERS	09/21/2023
A	REVISED PER ADDENDUM #3 - REV. PAY ITEM QTY	09/20/2023
⅓	PER FDOT LISTED SPECIES COMMENTS	05/02/2023
ß	PER FPL COMMENTS	12/14/2022
Δ	PER FDEP RAI #1 COMMENTS	09/09/2022
A	PER SJRWMD FIELD INSPECTION	08/23/2022

1-0311	
TH	
SS	
EC. 2021	ENGI
AS	MOIA BOWLE
/20/2022	CONSULTING

DESIGNED

DATE

CHECKED

DATE ISSUED

1835 20TH STREET VERO BEACH, FL 32960 PH. (772) 569-0035 FX. (772) 778-3617

MELBOURNE, FL - PH (321) 253-1510 FT. PIERCE, FL - PH (772) 468-9055

HISTORIC TRANS-FLORIDA RAIL TRAIL EXTENSION

SUMMARY OF QUANTITIES, PAY ITEMS AND DRAINAGE PIPES

INDIAN RIVER COUNTY

FLORIDA

US FISH AND WILDLIFE SERVICE SPECIAL CONSTRUCTION NOTES:

1. ALL CONSTRUCTION AND PAVING ACTIVITIES WILL OCCUR OUTSIDE OF THE FLORIDA SCRUB JAY NESTING SEASON WHICH IS FROM JULY 15TH TO FEBRUARY 15TH.

2. STORAGE OF MATERIALS AND EQUIPMENT ASSOCIATED WITH THE PROJECT WILL NOT OCCUR IN NEAR SUITABLE HABITAT FOR THE FLORIDA SCRUB JAY AND WILL BE LIMITED TO DISTURBED AREAS TO HAVE THE GREATEST EXTENT PRACTICABLE.

FEBRUARY 15TH TO JUNE 15TH



LISTED SPECIES / WILDLIFE SPECIAL CONSTRUCTION NOTES:

- 1. ALL MEASURES WILL BE TAKEN DURING CONSTRUCTION TO AVOID CONTACT WITH ANY LISTED SPECIES. IN THE EVENT OF LOCATING A DEAD, INJURED, OR SICK THREATENED OR ENDANGERED SPECIES. INITIAL NOTIFICATION WILL BE MADE TO THE NEAREST USFWS LAW ENFORCEMENT OFFICE IN VERO BEACH AND SECONDARY NOTIFICATION WILL BE MADE TO FWC.
- 2. CARE WILL BE TAKEN IN HANDLING SICK OR INJURED SPECIMENS (OF ANY FEDERALLY LISTED SPECIES) TO ENSURE EFFECTIVE TREATMENT AND CARE OR IN THE HANDLING OF DEAD SPECIMENS TO PRESERVE BIOLOGICAL MATERIAL IN THE BEST POSSIBLE STATE FOR LATER ANALYSIS AS TO THE CAUSE OF DEATH. IN CONJUNCTION WITH THE CARE OF SICK OR INJURED INDIVIDUALS, OR PRESERVATION OF BIOLOGICAL MATERIALS FROM A DEAD ANIMAL, THE FINDER HAS THE RESPONSIBILITY TO CARRY OUT INSTRUCTIONS PROVIDED BY LAW ENFORCEMENT TO ENSURE THAT EVIDENCE INTRINSIC TO THE SPECIMEN IS NOT UNNECESSARILY DISTURBED.
- 3. STANDARD PROTECTION MEASURES FOR THE GOPHER TORTOISE WILL BE DEPLOYED DURING PROJECT CONSTRUCTION.
- 4. SETS OF WILDLIFE EDUCATION SIGNS FOR THE FLORIDA SCRUB JAY WILL BE PLACED ALONG THE TRAIL TO EDUCATE USERS OF THE SPECIES.
- 5. INDIAN RIVER COUNTY COMMITTED TO A NO CONSTRUCTION ORDER DURING NESTING SEASON OF THE FLORIDA SCRUB JAY, WHICH IS FROM JULY 15TH TO FEBRUARY 15TH.

INDIAN RIVER COUNTY

6. THE CONTRACTOR WILL BE REQUIRED TO INSTALL SILT FENCE PRIOR TO INITIATION OF GROUND-DISTURBING ACTIVITIES. MAINTAIN FENCE THROUGHOUT CONSTRUCTION. AVOID DISTURBING OR CLEARING SCRUB JAY HABITAT FROM WITHIN DELINEATED AREAS. THEN REMOVE FENCE AFTER CONSTRUCTION IS COMPLETE

FEBRUARY 15TH TO JUNE 15TH



ADDENDUM 4

Δ	REVISIONS	DATE	. 1
			ı,
			ľ
4	REVISED PER ADDENDUM #3 - REV. NESTING RANGE	09/20/2023	Ŀ
ß	PER FDOT LISTED SPECIES COMMENTS	05/02/2023	
<u>/3\</u>	PER FPL COMMENTS	12/14/2022	. It
2	PER FDEP RAI #1 COMMENTS	09/09/2022	. F
A	PER SJRWMD FIELD INSPECTION	08/23/2022	

	21-0311	OB NO.
	H	ESIGNED
	SS	RAWN
Ē	DEC. 2021	ATE
MC	AS	HECKED
CO	12/20/2022	ATE ISSUED



1835 20TH STREET VERO BEACH, FL 32960 PH. (772) 569-0035 FX. (772) 778-3617

MELBOURNE, FL - PH (321) 253-1510

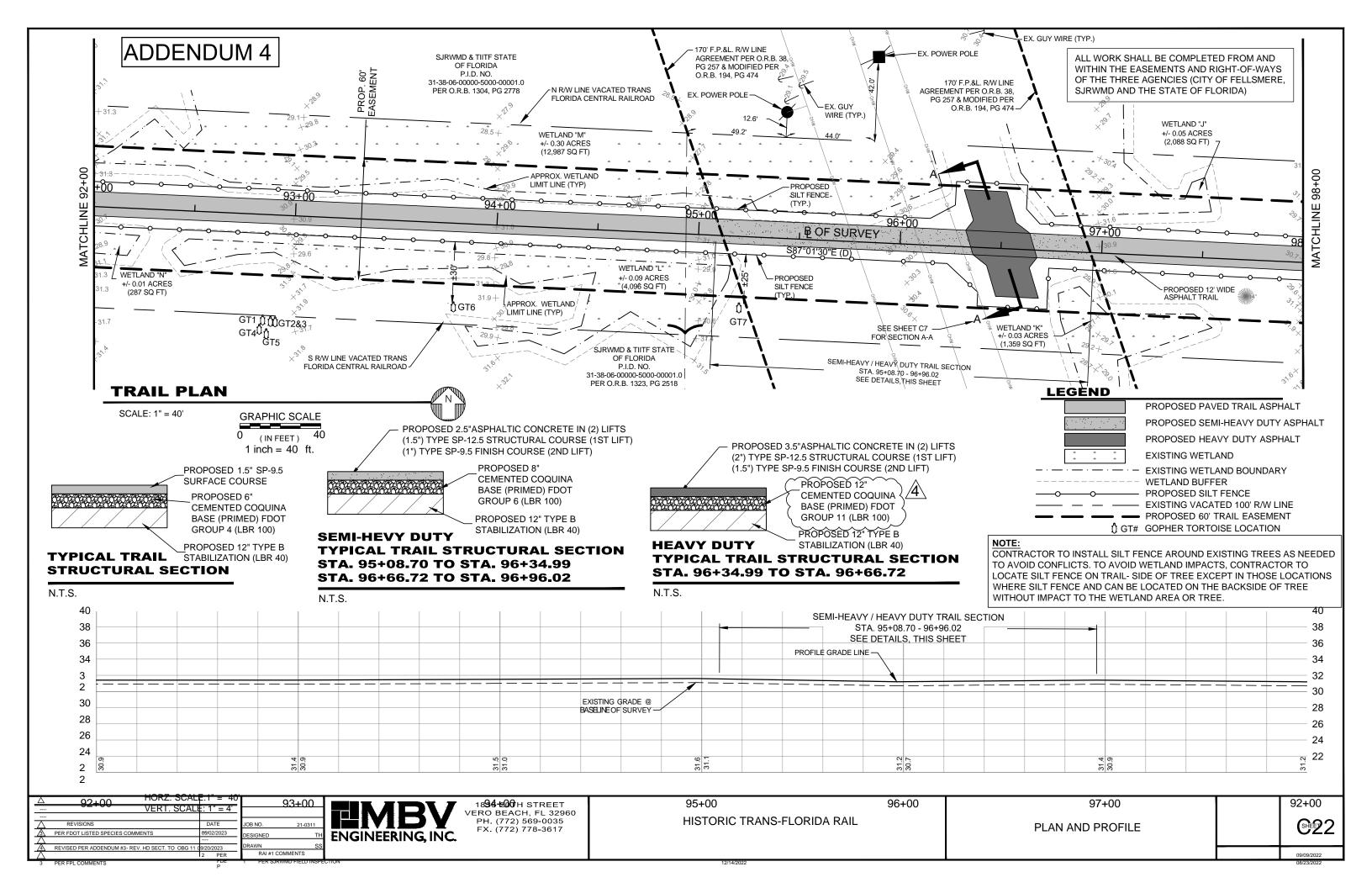
HISTORIC TRANS-FLORIDA RAIL TRAIL EXTENSION

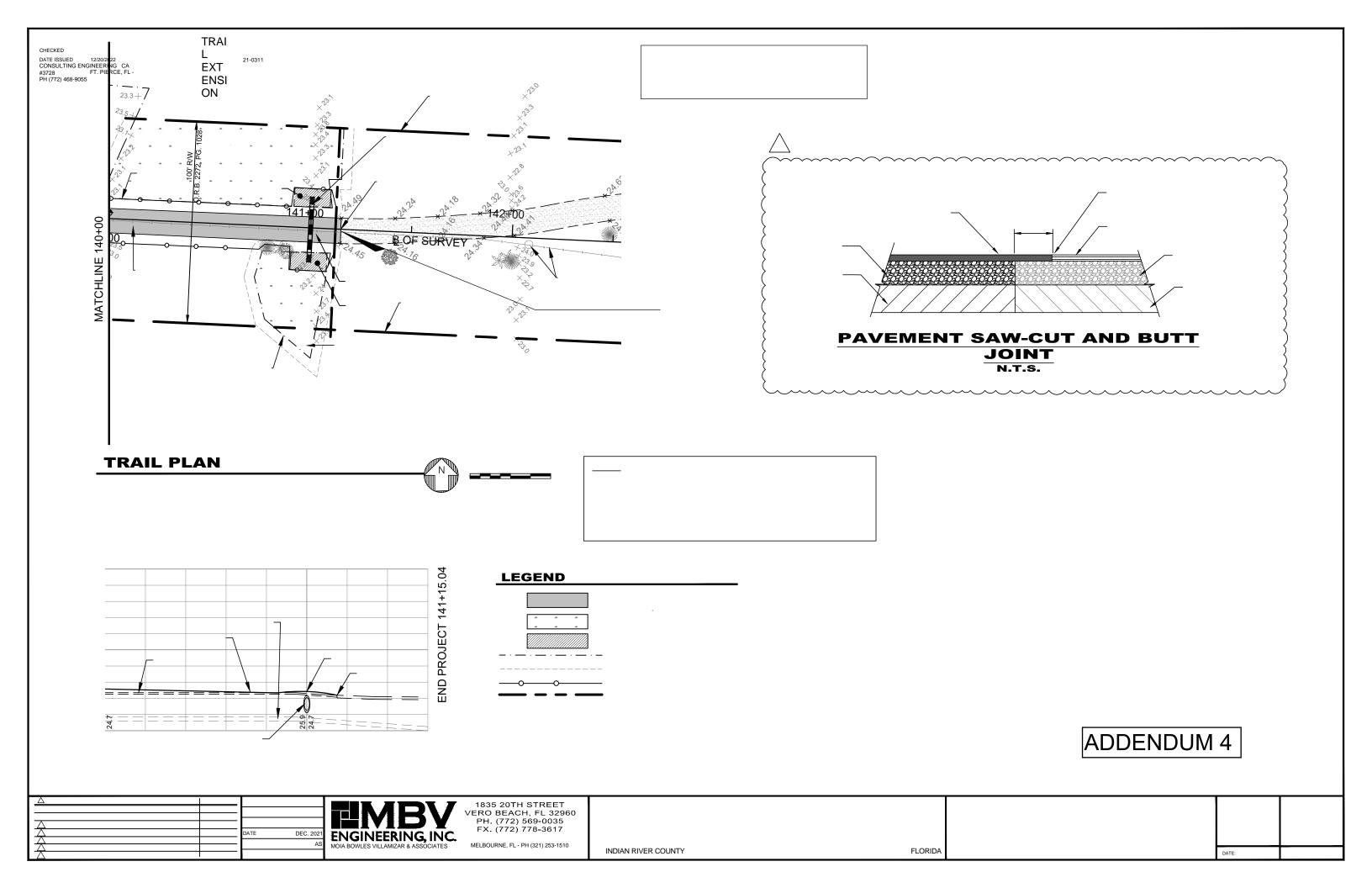
FLORIDA

LISTED SPECIES SPECIAL CONSTRUCTION NOTES

C9a

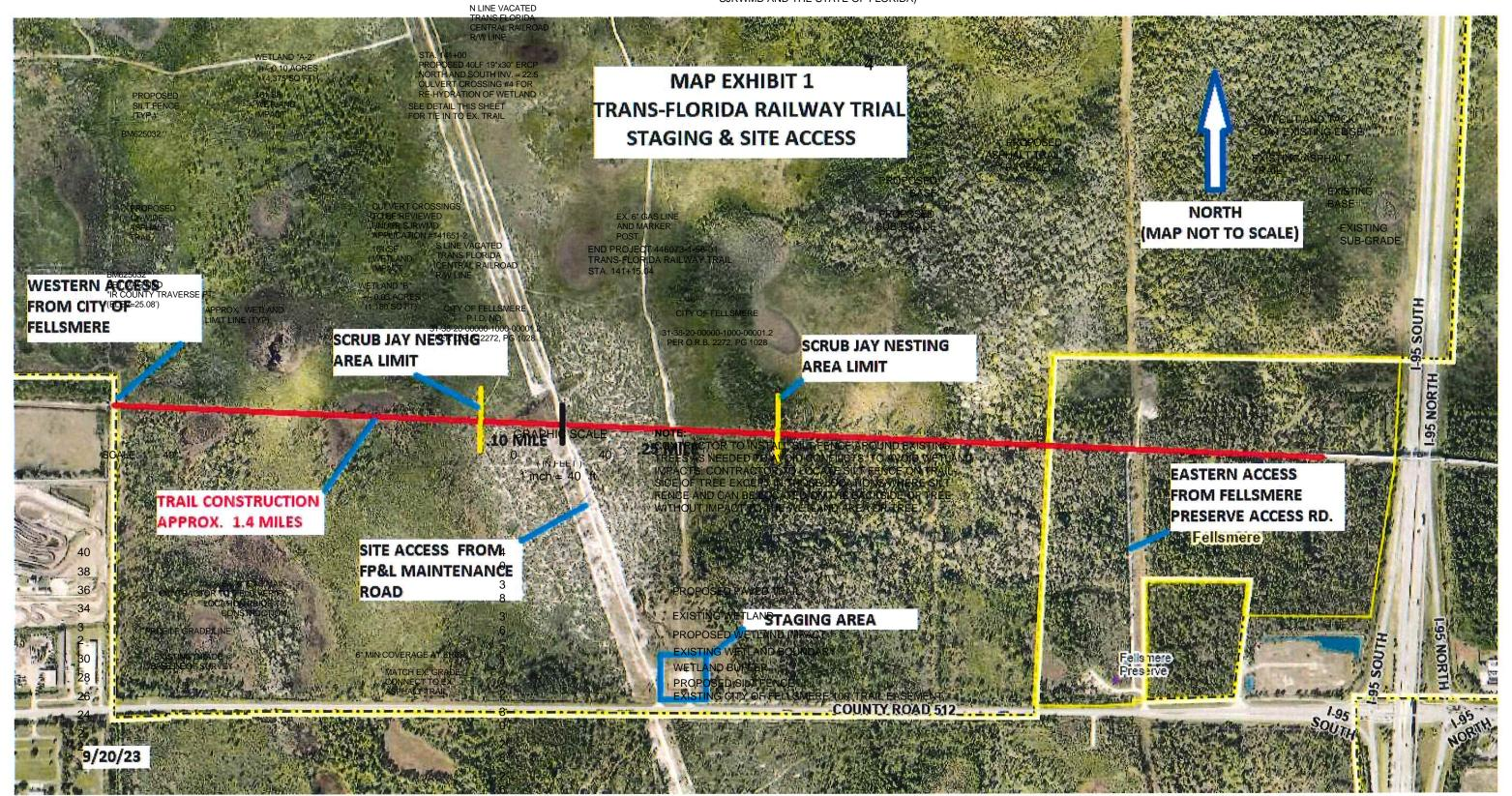
21-0311



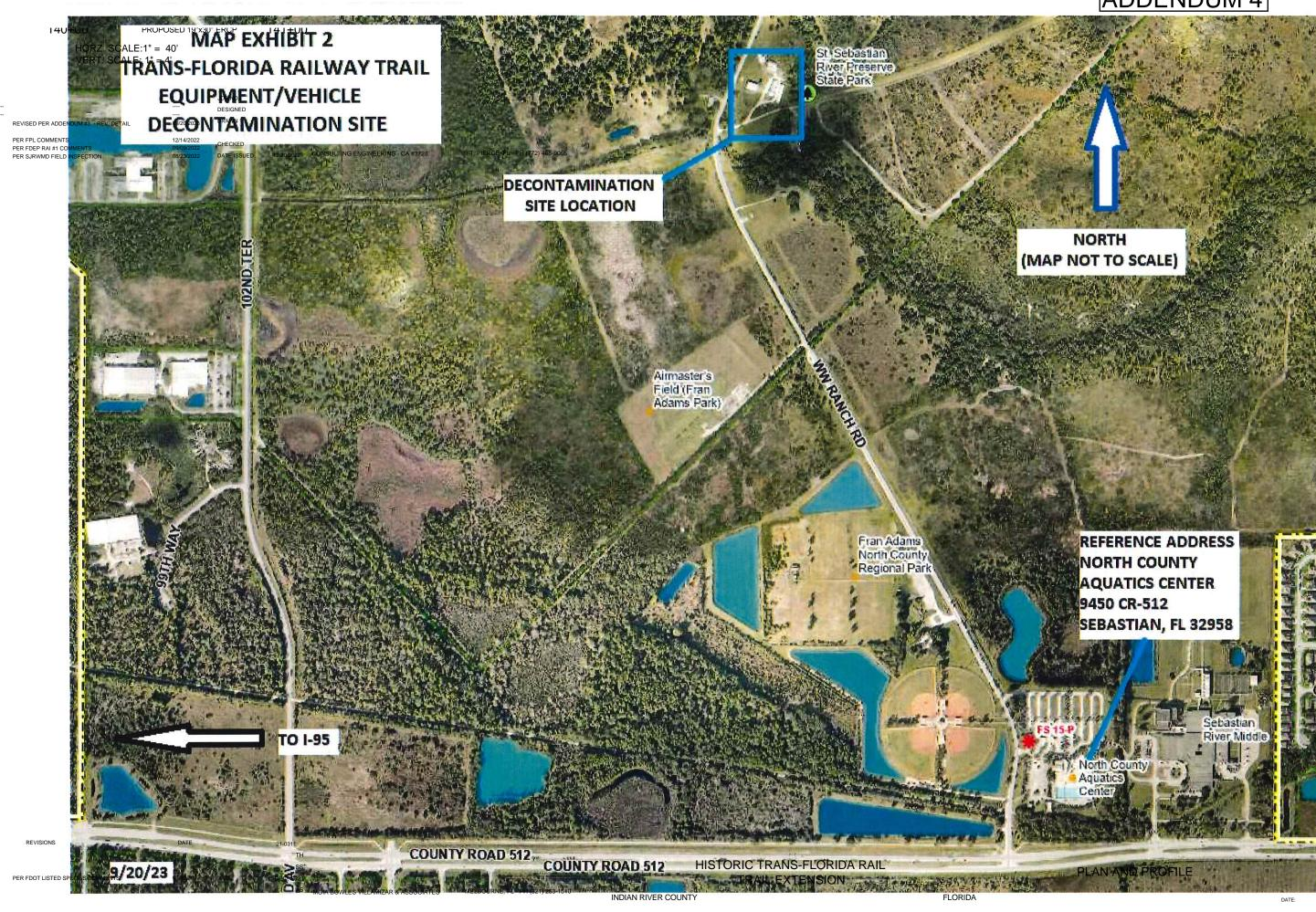


ADDENDUM 4

CITY OF FELLSMERE P.I.D. NO. 31-38-20-00000-1000-00001.2 PER O.R.B. 2272, PG 1028 ALL WORK SHALL BE COMPLETED FROM AND WITHIN THE EASEMENTS AND RIGHT-OF-WAYS OF THE THREE AGENCIES (CITY OF FELLSMERE, SJRWMD AND THE STATE OF FLORIDA)



ADDENDUM 4



SHE

C30

1-0311