TASK ORDER APPROVAL FORM

CONTRACT #:C22-3221-TDD	<u></u>								
TASK ORDER #: 2	CONTRACT: C22-3221-TDD MRD ASSOCIATES, INC.								
TASK ORDER AMOUNT: \$_48,074.00	COASTAL & ENVIRONMENTAL ENG SERVICES EXPIRES: 08/15/2025 W/2 1 YR RENEWALS								
OFFERED BY CONSULTANT:									
MRD Associates, Inc.									
FIRM'S NAME									
Michael R. Dombrowski									
REPRESENTATIVE'S PRINTED NAME									
Michael R. Janbourski									
SIGNATURE									
President	02/15/2023								
TITLE	DATE								
RECOMMENDED FOR APPROVAL (Department Director)	APPROVED BY OKALOOSA COUNTY (Per Purchasing Manual) Table 1								
Jennifer Adams Digitally signed by Jennifer Adams Date: 2023.02.16 07:19:25 -06'00'	DeRita Mason Digitally signed by DeRita Mason Date: 2023.02.16 07:45:05 -06'00'								
SIGNATURE	PURCHASING MANAGER								
TDD Director Charlotte Delaw spared on December of Delaw State of									
TITLE	DATE								
	Faye Douglas Digitally signed by Faye Douglas Date: 2023.02.16 10:07:46 -06'00'								
DATE	OMB Director/DATE								
	DATE								
COUNTY ADMINISTRATOR (if applicable)	CHAIRMAN (if applicable)								
DATE	DATE								
Revised January 21, 2020									

VIA EMAIL

February 15, 2023

Mr. Alex Fogg, Coastal Resource Manager Tourist Development Department **Okaloosa County** 1540 Miracle Strip Parkway Fort Walton Beach, Florida 32548 afogg@myokaloosa.com



Subject:

COASTAL AND ENVIRONMENTAL ENGINEERING SERVICES

CONTRACT NUMBER: C22-3221-TDD

Task Order 2 – Okaloosa Island and Destin Beach and Offshore Surveys 2023

Dear Mr. Fogg,

At your request, attached is Task Order 2 for the *Okaloosa Island and Destin Beach and Offshore Surveys* 2023 under the County's Contract Number C22-3221-TDD with MRD Associates, Inc.

If you have any questions, please feel free to give me a call at 850.654.1555.

Sincerely,

mrd associates, inc.

Michael Dombrowski, P.E.

Principal Engineer

md@mrd-associates.com

Okaloosa County Contract Number C22-3221-TDD Task Order 2 – Okaloosa Island and Destin Beach and Offshore Surveys 2023

COASTAL AND ENVIRONMENTAL ENGINEER SERVICES CONTRACT NUMBER C22-3221-TDD

Task Order 2 – Okaloosa Island and Destin Beach and Offshore Surveys 2023 Scope of Work

MRD Associates, Inc. (MRD) will conduct beach and offshore surveys along Okaloosa Island and City of Destin shoreline for Okaloosa County (COUNTY) which will include:

- 1) Okaloosa Island 16 profile lines (FDEP Monuments R-1 to R-16); and,
- 2) City of Destin 34 profile lines from East Pass (R-17) to the Okaloosa-Walton County line (R-50).

I. SCOPE OF WORK

Task 1.0 Beach and Offshore Profiles

Dewberry Engineers, Inc. (sub-contractor to MRD) will perform beach and offshore profile surveys from FDEP Monuments R-1 through R-16 (16 profiles) as shown in Figure 1, and from FDEP Monuments R-17 through R-50 (34 profiles) as shown in Figure 2 for a total of 50 profile lines. All work shall be conducted under the direct responsible charge of a Florida Licensed Professional Surveyor and Mapper and be in accordance with "Section 01000 Beach Profiling Topographic Surveying" and "Section 01100 Offshore Profile Surveying" specified in "Monitoring Standards for Beach Erosion Control Projects", prepared by DEP, edited October 2014 (or later), as well as Chapter 5J-17, Florida Administrative Code (FAC). Vertical and horizontal data will be collected and presented in feet based upon the North American Vertical Datum of 1988 (NAVD 88) and Florida State Plane Coordinate System, North American Datum of 1983/1990 (NAD 83/90), respectively.

Beach profiles shall begin at least 200 feet landward of the R-monument and extend seaward to a reasonable wading depth. The beach profiles will be conducted using standard Real-Time Differential Global Positioning System (RTK/DGPS) surveying techniques. Elevations shall be taken at a maximum of 10-foot intervals along each profile line and at all grade breaks or major changes.

Offshore profiles shall extend a minimum of 3,000 feet seaward of the R-monument and have adequate overlap with the seaward limit of the wading survey. Soundings shall be obtained continuously along the offshore profiles and be acquired using a survey vessel with centrally located, hull -mounted transducer. Horizontal positioning will be acquired, and soundings obtained by RTK using a single-frequency fathometer and Trimble Real-time RTK/DGPS. Coastal Oceanographics' "HYPACK" system will be used for vessel navigation, data collection/storage and for merging the beach and offshore data. All calibrations including fathometer, horizontal position, measurement of static draft, squat and settlement shall be conducted and documented in accordance with published requirements.

Okaloosa County Contract Number C22-3221-TDD Task Order 2 – Okaloosa Island and Destin Beach and Offshore Surveys <u>2023</u>

Upon completion of the surveys, the raw data will be reviewed and processed. Electronic spikes and/or other anomalies shall be removed and/or reconciled after comparison with fathometer charts. The beach and offshore data will be merged and edited to form a continuous string of profile data and plotted along with historic profile lines. The bathymetric data will be contoured at appropriate scaled intervals and plotted. The Task 1.0 surveys will extend offshore beyond the depth of closure and will be used to calculate the shoreline position, and shoreline and volume changes and rates both above and below the MHWL.

II. INFORMATION TO BE PROVIDED BY THE COUNTY

The COUNTY will provide MRD with any survey data of the Study Area (beach and offshore surveys) in digital format, monitoring reports, and other relevant information.

III. ASSUMPTIONS AND EXCLUSIONS


This investigation will be limited to the services listed in Task 1.0.


IV. FEES AND EXPENSES, AND SCHEDULE

Total estimated Fees and Expenses for the described services shall be \$48,074.00.

The beach and offshore surveys will be performed in June 2023 – weather dependent and may commence within 2 weeks of receiving the Notice to Proceed. The survey data will be processed and submitted to the COUNTY within 60-days of completion of the field surveys. Refer to the attached breakdown of fees.

Michael R. J	Sanbrauski	February 15, 2023
Signature		Date
Michael Dombrow Printed Name, Titl		
	REMAINDER OF PAG	GE INTENTIONALLY LEFT BLANK






Okaloosa Island – Monitoring limits from DEP Monument R-1 to R-16.

Figure 1.

Okaloosa County Contract Number C22-3221-TDD Task Order 2 – Okaloosa Island and Destin Beach and Offshore Surveys 2023





Destin, Florida-Monitoring limits from DEP Monument R-17 to R-50.

re 2. Desti

City of Destin and Okaloosa Island, Florida

Beach and Offshore Surveys
Contract Number C22-3221-TDD Task Order No. 2
February 15, 2023

HOURS AND FEE ESTIMATE BY TASK																
	MRD Associates, Inc.					DEWBERRY Engineers, Inc.							Totals			
TASK	Principal Engineer \$245	Senior Engineer \$205	Engineer II \$155	Engineer Tech I \$85	Sub-Totals FEES EXPENSES		Surveyor VII \$160	Survey Crew \$220	Surveyor IV \$112	CADD Tech III \$120	Admini. Pro. II \$90	Sub-Totals FEES EXPENSES		FEES	EXPENSES	FEES AND EXPENSES
.0. BEACH AND OFFSHORE SURVEYS																
1.1. Beach and Offshore Surveys - Okaloosa Island (16 profiles)	1.0	1.0	0.0	2.5	\$662.50	\$0.00	10.0	30.0	30.0	20.3	8.0	\$14,716.00	\$0.00	\$15,378.50	\$9.00	\$15,378.50
1.2. Beach and Offshore Surveys - Destin (34 profiles)	1.0	1,0	0.0	6,3	\$985.50	\$0.00	30.0	60,0	60.0	44.0	19.0	\$31,710.00	\$0,00	\$32,695.50	\$0.00	\$32,695,50
TOTALS:	2,0	2.0	0,0	8.8	\$1,648.00	\$0,00	40.D	90.0	90,0	64.3	27.0	\$46,426.00	\$0.00	\$48,074.00	\$0,00	\$48,074.00

